Halfmoon Creek and the Rapid Stream Delisting Strategy



Logan Stenger, Chesapeake Conservancy

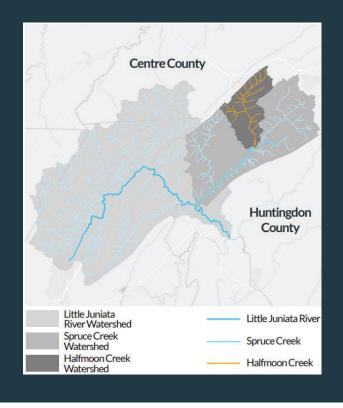


Agenda

- Halfmoon Creek Overview
- Development of WIP
- Rapid Stream Delisting
- Progress to date/Advancing restoration

Halfmoon Creek Watershed

- Located in Centre/Huntingdon counties
- Part of Juniata River watershed




Halfmoon Creek Watershed

- Located in Centre/Huntingdon counties
- Part of Juniata River watershed
- Chapter 93 High-Quality, Coldwater
- Natural reproduction "wild" trout stream
- Impaired for sediment
 - Cropland/pasture runoff
 - Grazing in riparian areas
 - Development



Development of Watershed Implementation Plan (WIP)

- WIP development led by <u>Chesapeake</u>
 <u>Bay Foundation</u>
 - In response to the TMDL
 - Opens door for more funding to implement restoration work!
- Completed in July 2021
- Key takeaways:



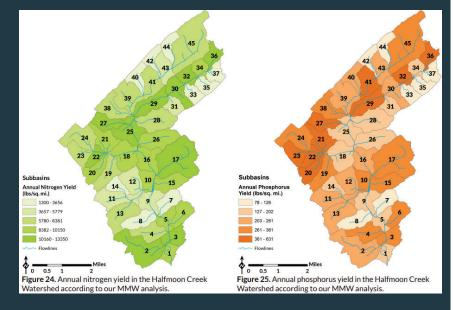
Key Takeaway #1 – Existing progress

- Project/Practice Implementation
 - O Barnyard BMPs (Heavy Use Areas, Manure Stacking) >97,000 sq ft
 - o Riparian Buffers >60 acres
 - o Stream Restoration >19,000 ft
 - No-till 335 acres
 - Cover Crops >450 acres
- Water Quality Monitoring
 - 2019 assessment 8 sites total
 - One site in headwaters improved significantly since 2007, but still below impairment threshold
 - Remaining sites remained low with only slight changes since 2007



Key Takeaway #2 – Moving forward...

- Modeling nutrient and sediment yields and BMP opportunities
- Restoration Area Prioritization→ Rapid Stream Delisting!



What is Rapid Stream Delisting?

- 40+ organizations participating since 2016.
- Common agenda: "Focusing water quality improvement projects where they can yield the biggest bang for the buck," driven by GIS-based prioritization of local priorities.
- Evolution of partnership around water quality outcomes.
- In 2020--set goal of working together to de-list agriculturally impaired streams over next 10-12 years.

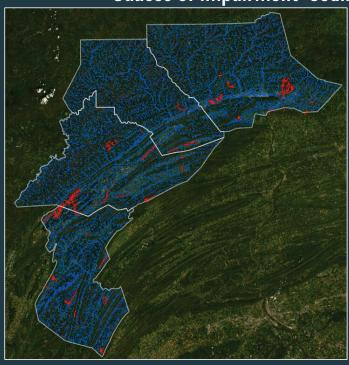


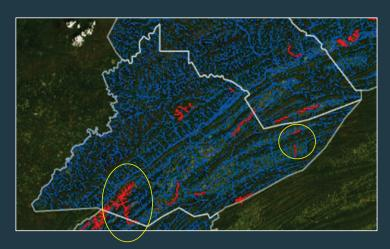




*Rapid means 102 years

Source of Impairment: Agriculture Causes of impairment: Sediment and nutrients





Halfmoon Creek Partners

















AND NATURAL RESOURCES











Funding Sources/Partners

- State
 - o DEP Growing Greener
 - o DEP Section 319
 - O DCNR Buffer grants
- Federal
 - NRCS programs (EQIP, RCPP, CREP)
 - o NFWF (INSR, SWG)
 - Federal Earmark
- Private Foundations
 - Hamer
 - Degenstein
 - o RK Mellon
 - Foundation PA Watersheds

















Progress: Halfmoon Creek – Bald Eagle

- 9.6 miles of impaired stream
- 9 landowners have completed projects
 - Agricultural BMPs
 - Stream restoration
 - o Riparian buffers
- No projects scheduled at the moment, emphasis on outreach to new landowners.



Progress: Halfmoon Creek – Bald Eagle

- 9.6 miles of impaired stream
- 9 landowners have completed projects
 - Agricultural BMPs
 - Stream restoration
 - o Riparian buffers
- No projects scheduled at the moment, emphasis on outreach to new landowners.
- Monitoring and Delisting!



Progress: Halfmoon Creek – Loveville Catchment

- 5.9 miles of impaired stream
- 7 landowners have completed projects
 - Agricultural BMPs
 - Stream restoration
 - Riparian buffers (+5 acres this spring)
- 1 project slated for 2025 construction, outreach to another for CNMP development.



Progress: Halfmoon Creek – Confluence Catchment

- 4 miles of impaired stream
- 3 landowners have completed projects
 - Stream restoration
 - o Riparian buffer
 - Livestock fencing and crossings
- Another 3 landowners slated for 2025 project implementation!
 - This will complete all opportunity parcels!



Progress: Halfmoon Creek – Confluence Catchment

- 4 miles of impaired stream
- 3 landowners have completed projects
 - Stream restoration
 - o Riparian buffer
 - Livestock fencing and crossings
- Another 3 landowners slated for 2025 project implementation!
 - This will complete all opportunity parcels!



Moving Forward

- WIP remains a model for conservation direction in the watershed.
- Continuing to advance projects
 - o Implementation
 - Outreach
- Monitoring
- Rapid Stream Delisting expansion!
 - Maryland and Virginia









Questions?

Contact Info

Logan Stenger
Project Manager
Chesapeake Conservancy
lstenger@chesapeakeconservancy.org
(570) 372-4086

