

Recording Section 319 Grant Projects in the PracticeKeeper Database

Section 319 Annual Grantees Meeting May 28, 2024

Josh Shapiro, Governor


Jessica Shirley, Interim Acting Secretary

1


Objectives

- ♦ To understand the reason for the change in process.
- ♦ To identify the timing of the change and who it affects.
- ♦ To know where to find training and instructions.
- ◆ To recognize who to contact with questions.

NPS Management Plan and Annual Report





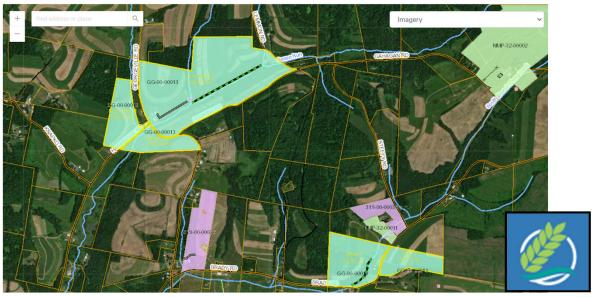


3

Chesapeake Bay Reporting to EPA

- · Attributes being tracked:
 - BMP type (name)
 - BMP subtype
 - Status
 - BMP location
 - Latitude and Longitude is based on the calculated centroid of the BMP
 - County is derived from the intersection of the drawn BMP and county boundaries
 - HUC Watershed is derived from the intersection of the drawn BMP and watershed boundaries
 - · Implemented date
 - Implemented amount
 - Unit of measure
 - · Funding source
- Scale or Geographic areas: BMPs are manually drawn on a map from which location data is derived





5





Growing Greener and Section 319 Grants Goals & Accomplishments Instructions (2022)

Courses

Category: Funding and Grants




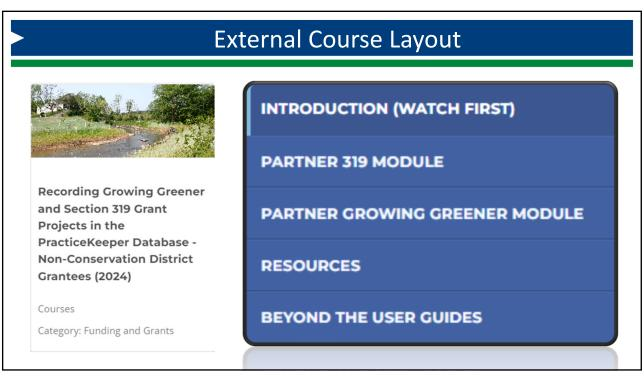


Recording Growing Greener and Section 319 Grant Projects in the PracticeKeeper Database (2022)

Courses

Category: Funding and Grants





Internal Course Layout



Recording Growing Greener and Section 319 Grant Projects in the PracticeKeeper Database -Conservation District Grantees (2024)

Courses

Category: Funding and Grants

INTRODUCTION (WATCH FIRST)

PARTNER BMP APPROVAL PROCESS

RESOURCES

BEYOND THE USER GUIDES

BEYOND THE USER CUIDES

9



Your DEP Project Advisor

Watershed Support Section

RA-EPWATERSHEDSPPRT@pa.gov